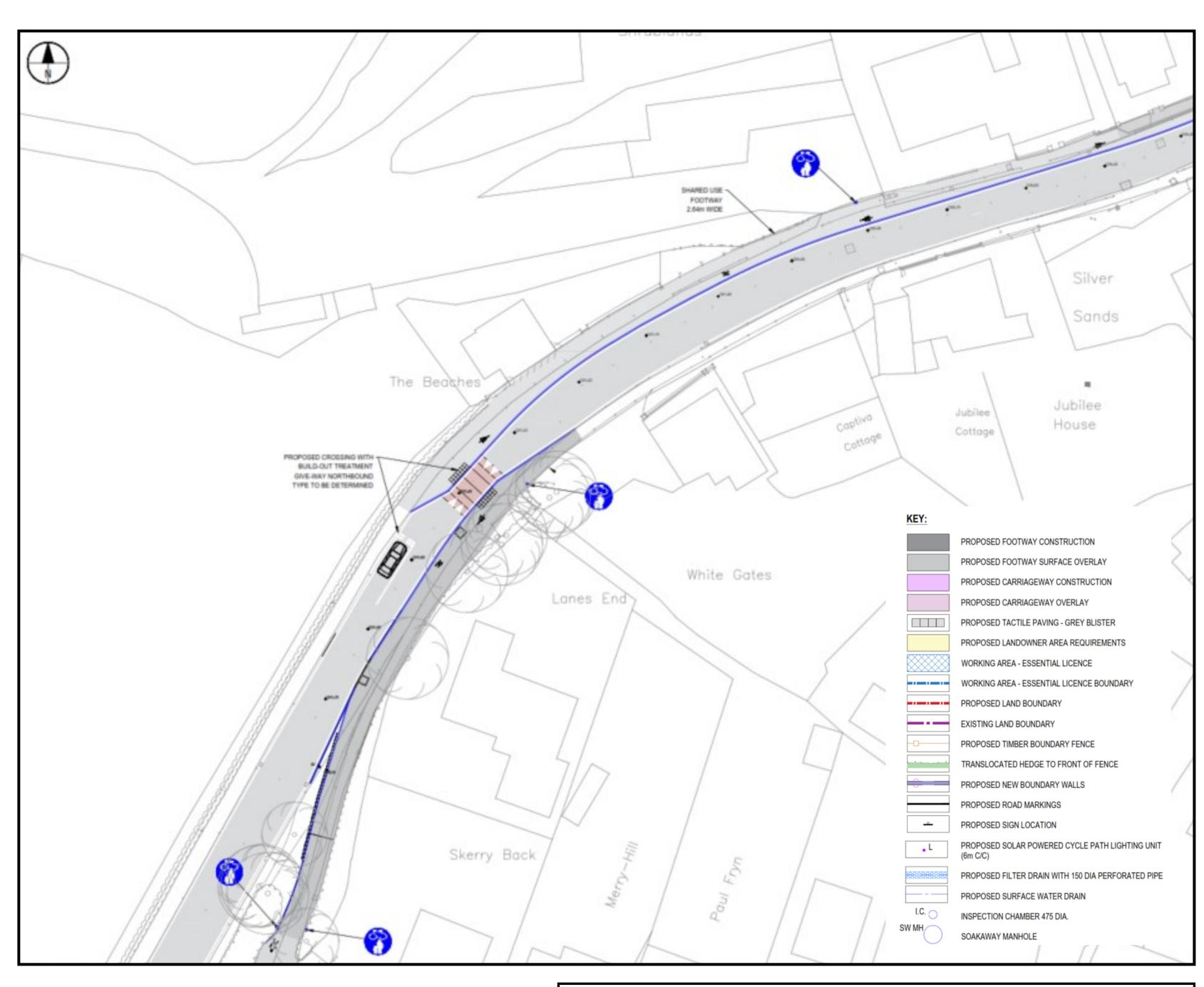
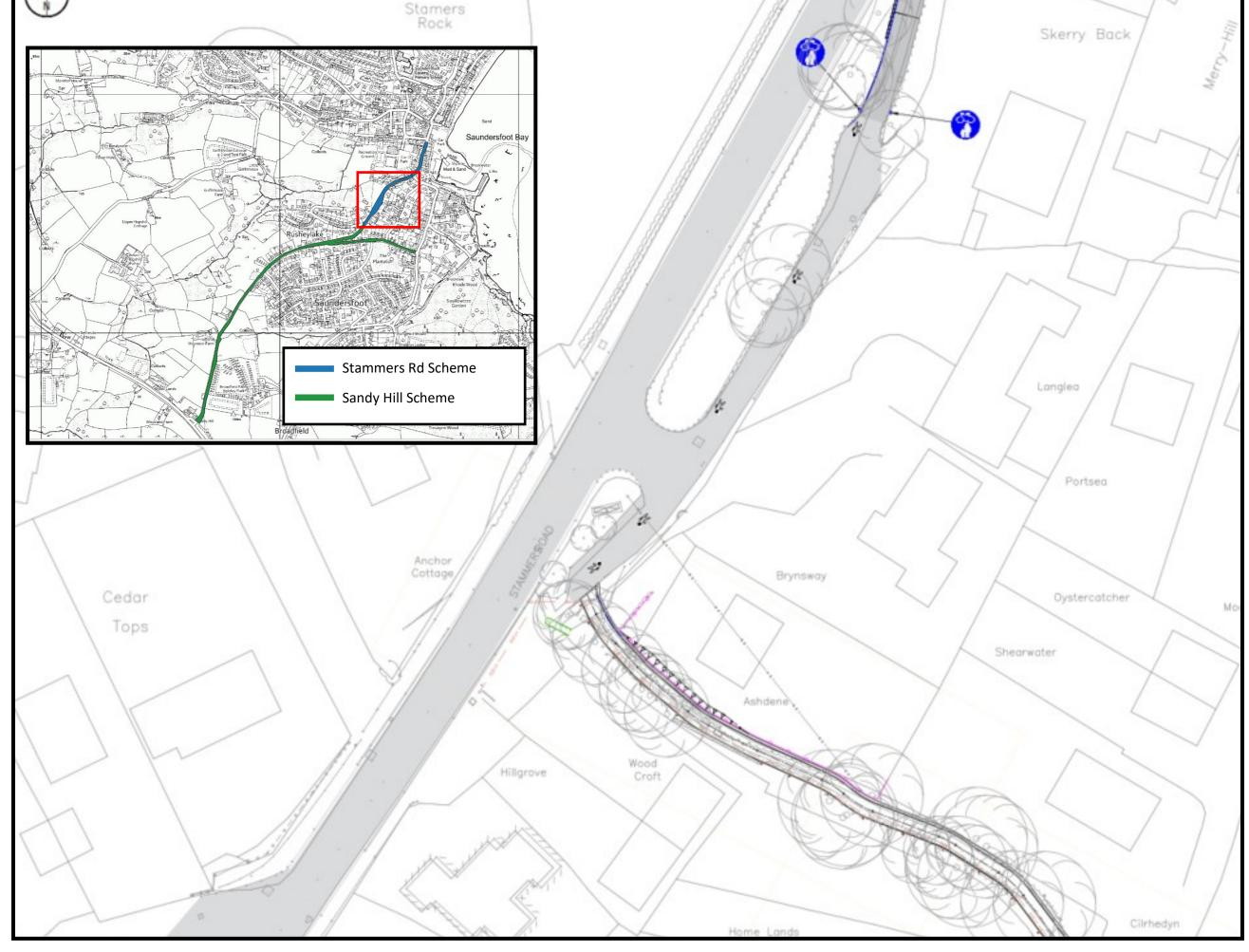
## Stammers Road Active Travel Scheme—Old Stammers

PLACE: SAUNDERSFOOT







## **OLD STAMMERS ROAD SCHEME**

Provision of a continuous Shared Use Path route for pedestrians and cyclists between Saundersfoot Harbour and Stammers Road

Forms Phase 2 of the overall wider scheme, connecting the Harbour with Saundersfoot Station.



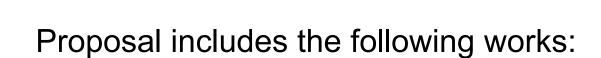


Ariennir gan

Lywodraeth Cymru

Funded by

Welsh Government



- Proposed crossing with build-out treatment
- Give-way, northbound, (type to be determined)
- Cycle path (2.64m wide) linking onto Sandy Hill Road
- Improved shared use path onto St Brides Lane (footpath) and carriageway
- Localised carriageway widening at Old Stammers / B4316 junction
- Improved footway and carriageway surfacing along route
- Increases connectivity between village core and Sandy Hill Rd / A478, as part of wider strategic route.